HYBRID MEETING AGENDA

RSVP Here: https://signupforms.com/registrations/31724



Sustainable Groundwater Management Program (SGMP) SGMA Tribal Advisory Group November 1, 2023, 1:00 p.m. – 3:00 p.m.

In-Person Component: Hosted by the Rincon Band of Luiseño Indians

Location: One Government Center Lane, Valley Center, CA 92082; (760) 749-1051 ext. 375 **Virtual Component:**

Microsoft Teams: Click here to join the meeting Or call in (audio only): +1 916-573-2034,,366687380# Meeting ID: 235 996 292 071, Passcode: HTzWha

Meeting Objectives

- Updates on SGMP and State Water Resources Control Board (SWRCB) Activities
- General Tribal Updates and Participation in Groundwater Sustainability Agencies (GSAs) and Groundwater Sustainability Plan (GSP) Implementation and Regional Spotlights

TIME	ITEM	PRESENTERS / HOSTS
12:00 p.m.	Hosted lunch for all in-person attendees	San Luis Rey Indian Water Authority
1:00 p.m.	Meeting Welcome & Introductions	Chairman Bo Mazzetti, Rincon Band of
20 mins	Introductions and Opening Remarks	Luiseño Indians and President of San Luis
		Rey Indian Water Authority
1:20 p.m.	Meeting Goals and Desired Outcomes	Anecita Agustinez, DWR Tribal Policy
10 mins		Advisor
		Paul Gosselin, Deputy Director, DWR SGMP
1:30 p.m.	SGMP and SWRCB Updates	
30 mins	• SGMP Updates – see Att.1 for more	Paul Gosselin
	information	
	 SWRCB State Intervention: Probationary 	Sarah Sugar, Senior Environmental
	Hearings Schedule and Tribal Engagement –	Scientist, SWRCB SGMA Program
	see Att.2 for more information	
	See Att.4 for general SGMP info and resources	
2:00 p.m.	General Tribal Updates and Participation in GSAs	Facilitated by Anecita Agustinez
30 mins	and GSP Implementation	
2:30 p.m.	Regional Spotlight, Open Discussion	
20 mins	Coachella Valley Salt & Nutrient Management	Meagan Wylie, Zephyr Collaboration
	Plan (CV-SNMP)	
	DWR Region Office Tribal Liaisons – see Att.3 for	
	more information	
2:50 p.m.	Tribal Roundtable Discussion on 2024 Meetings	Facilitated by Anecita Agustinez
10 mins		
3:00 p.m.	Adjournment	Facilitated by Anecita Agustinez

ATTACHMENT 1 – BACKGROUND ON SGMP AND DWR RESOURCES

October 2023 Groundwater Conditions Update

The Department of Water Resources (DWR) has released the October 2023 Groundwater Conditions Update, which provides a look back at groundwater conditions during the 2023 Water Year informed by DWR's groundwater data and tools. This year's report shows that while the 2022/2023 storms relieved statewide drought conditions, California's groundwater aquifers, a significant source of water for the state, remain depleted. It will require several more wet years and more focused efforts to increase recharge and reduce pumping to recover from the cumulative depletion of groundwater aquifers that has occurred over the years. The report also describes this year's flood response and how state and local actions to expedite groundwater recharge projects played a critical role in helping to protect communities from flood impacts while replenishing depleted groundwater basins.

DWR produces a Groundwater Conditions Update annually in October to summarize the past water year to help state and local agencies make management decisions informed by the latest conditions. DWR also produces a more robust annual Groundwater Conditions Report each spring which includes more up-to-date data that is not yet available at the end of each water year. These semi-annual reports support DWR's comprehensive California's Groundwater (Bulletin 118) publication which is updated every five years. This suite of reports is critical in providing knowledge and understanding about California's groundwater system that is necessary for state and local agencies to plan and implement management actions that will help to ensure long-term resiliency of the state's groundwater supply. The latest groundwater information, live statistics, and a series of interactive dashboards can be found on California's Groundwater Live groundwater tool.

New and Anticipated Guidance Documents

Guidance on Interconnected Surface Water (ISW)

DWR is developing a series of technical papers focusing on defining ISWs, approaches for determining depletions of ISW, application examples, and guidance for the GSAs to consider when implementing the GSP Regulations for the depletions of ISW. The documents will be rolled out in phases to support implementation of the recommendations for upcoming periodic evaluations and progressing local GSPs.

These resources are currently in development – please see the Fact Sheet on the following pages for a timeline and more information, including a general overview of the technical aspects of ISW. Topic Papers will discuss the quantification of depletions of ISW due to pumping, anticipated in the following sequence:

- 1. Topic Paper 1: Introduction to ISW (Coming soon)
- 2. Topic Paper 2: Techniques for estimating depletion of ISW (Coming soon)
- 3. Topic Paper 3: Examples of approaches for estimating depletion of ISW (Coming soon)

Additionally, a guidance document will also be developed for Sustainability Agencies to consider when establishing ISW sustainable management criteria to quantify and manage depletions of ISW for their groundwater basin. This guidance is anticipated for Spring/Summer 2024.



Guidance on Groundwater Sustainability Plan (GSP) Implementation

DWR released its <u>Groundwater Sustainability Plan Implementation: A guide to Annual Reports, Periodic</u> <u>Evaluations, and Plan Amendments</u>, which provides guidance to groundwater sustainability agencies (GSAs) preparing these documents under SGMA and the GSP Regulations.

The Department also released a <u>Frequently Asked Questions and Available Resources</u> document that provides commonly asked questions and answers about Annual Reports, Periodic Evaluations, and GSP Amendments. These resources do not create any requirements or obligations for GSAs; the information is intended to clarify the necessary content of the documents already required by SGMA and the GSP Regulations.

Reminder: 'Be Well Prepared' Program

DWR <u>announced the official launch</u> of the new <u>Be Well Prepared</u> program in May 2023, that provides information and resources to help well owners, well users, and local agencies be ready for impacts of climate-driven weather extremes on groundwater supplies and drinking water wells. DWR has released three helpful flyers (in multiple languages):

- What Do I Do if My Well Goes Dry? (English, Spanish, and Hmong)
- Understanding Groundwater A Guide for Well Users (English, Spanish, and Hmong)
- Who to Contact Resources for Well Owners (English, Spanish, and Hmong)

Please contact <u>sgmps@water.ca.gov</u> with any questions. To find more information about the State's Drought Response and Assistance, please visit <u>drought.ca.gov</u>.

Reminder: Other Resources and Information

Learn more about SGMA and the importance of groundwater by viewing DWR's <u>Groundwater: California's Vital Resource</u> video, the SGMA Overview Brochure (in an <u>online version</u> which is best shared and viewed online, and an <u>11-inch by 17-inch printable version</u> that interested parties can print), and the <u>SGMA Groundwater StoryMap</u>. The SGMA Overview Brochure is also available in a <u>Spanish online version</u> and a <u>Spanish 11-inch by 17-inch printable version</u>.

A <u>Groundwater Recharge website</u> was launched in the spring to educate the public about recharge as a key strategy throughout California to manage water through climate-driven weather extremes, including prolonged drought and periodic intense storm events. The website features recharge project videos and describes the strong and coordinated steps the State is taking to expedite and track groundwater recharge initiatives.



Information Sheet | **Development of SGMA Guidance** for **Depletions of Interconnected Surface Water (ISW)**

Introduction

This project summary is intended to provide a general overview of the timing and content of the technical aspects of interconnected surface water (ISW) and guidance for complying with Groundwater Sustainability Plan (GSP) Regulations for the depletions of interconnected surface water (ISW) as part of the implementation of the Sustainable Groundwater Management Act. The documents will be rolled out in phases to support implementation of the recommendations for upcoming periodic evaluations and progressing local GSPs. The first phase will include three Topic Papers discussing the quantification of depletions of ISW due to pumping and is expected to be released Fall of 2023. Phase two will focus on the considerations and approaches to establish Sustainable Management Criteria based on local conditions with Draft and Final release expect during Spring and Summer 2024, respectively.

	2023				2024								
	Aug	Sept	Oct	Nov	Dec	Jan	Feb	Mar	Apr	May	June	July	Aug
	Introd	uction to	ISW	i									
PHASE 1		ques for ion of IS		ng									
		oles of ap nting dep											
PHASE 2			Guida	nce for e	stablish	ing SMC	for depl	etions o	f ISW				

Topic Paper 1: Introduction to ISW

This topic paper will aid in defining the concepts of interconnected surface water, that includes streams, wetlands, and lakes, as it relates to the requirements under SGMA and the GSP Regulations. The topic paper will begin with a discussion on what ISW is and where it occurs and conclude with a discussion on characteristics, occurrence, and relationships to groundwater pumping that may deplete surface water. The paper will also discuss some of the most common misconceptions related to depletion of surface water.

Topic Paper 2: Techniques for estimating depletion of ISW

This topic paper will present the available published methodologies that can be used to develop estimates of the location, timing, and quantity of depletions of ISW. The methods will include a range of solutions from simple analytical solutions to complex numerical models based on published and available information. The paper will also provide sources for available supporting monitoring and conceptualization data.

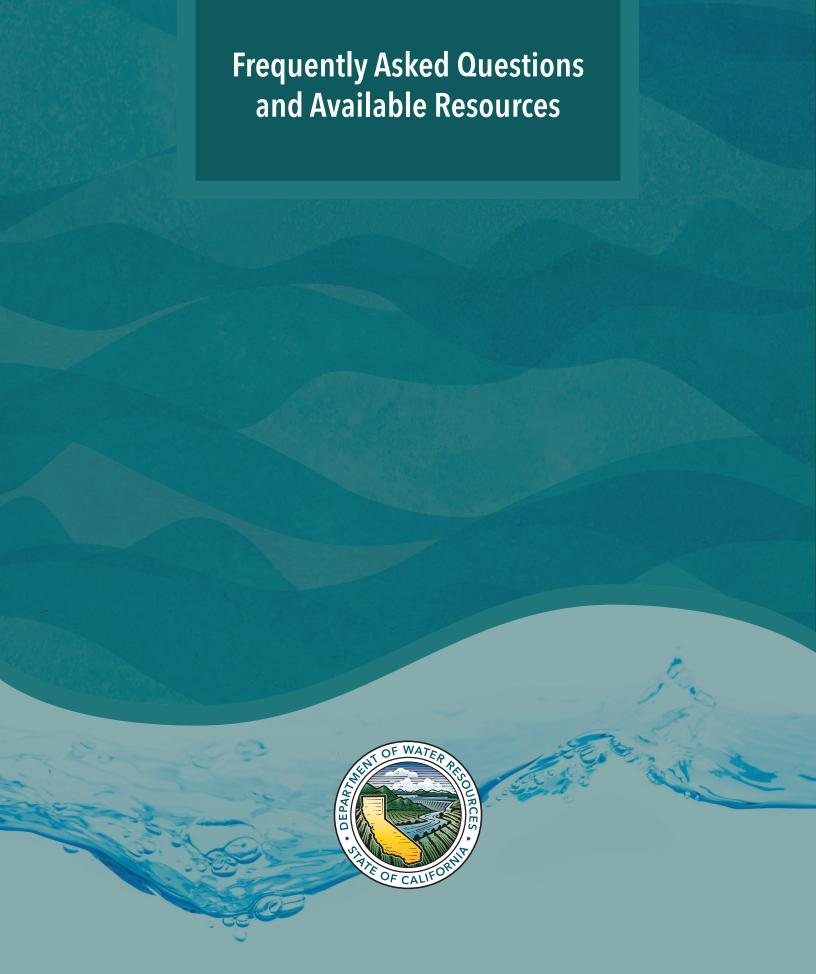
Topic Paper 3: Examples of approaches for estimating depletion of ISW

This topic paper will provide examples and considerations for a variety of hypothetical situations of varying complexity that can be used to estimate flow between stream and aquifer systems within the basin, including the location, quantity, and timing of depletion of ISW due to groundwater pumping. The examples offered will include those using analytical techniques, as well as those that rely on numerical methods. Typical data and information sources to support the analysis will be discussed and select applications representing various field conditions will be presented.

Guidance for establishing SMC for depletions of ISW

The Groundwater Sustainability Plan Regulations requires Sustainability Agencies to quantify and manage depletions of ISW. This document will provide guidance for Sustainability Agencies to consider when establishing ISW sustainable management criteria for their groundwater basin. The three topic papers described above are being developed to support this guidance document. It is anticipated that this guidance document will be released for public comment prior to finalization.





FREQUENTLY ASKED QUESTIONS FOR ANNUAL REPORTS, PERIODIC EVALUATIONS, AND PLAN AMENDMENTS

This document provides commonly asked questions and answers about Annual Reports, Periodic Evaluations, and Groundwater Sustainability Plan (GSP or Plan) Amendments, to help guide groundwater sustainability agencies (GSAs or Agencies) during implementation of their GSPs consistent with the Sustainable Groundwater Management Act (SGMA) and GSP Regulations.

1. What is an Annual Report, a Periodic Evaluation, a Plan Amendment, and a Periodic Review?

An **Annual Report** is a report prepared and submitted to the Department of Water Resources (Department) by April 1 of every year, for all basins with a GSP or Alternative. The report acts as a yearly status update and presents data gathered over the previous water year for each applicable sustainability indicator and provides an analysis of that data in relation to the sustainable management criteria established in the GSP. The report also identifies any issues or data gaps that still exist in the basin and provides an implementation status update on all the projects and management actions identified in the GSP. Additionally, data associated with the Annual Report are required to be submitted via the SGMA Portal Monitoring Network Module; (see Water Code § 10728 and 23 CCR § 356.2). Also, refer to SECTION 2 of the Guide to Annual Reports, Periodic Evaluations, and Plan Amendments for additional information about Annual Reports.

A **Periodic Evaluation** is an evaluation of the implementation of an approved GSP performed by the GSA, which is described in a written assessment submitted to the Department. The periodic evaluation represents a progress report for each evaluation cycle (i.e., at least every five years after initial GSP submission). It summarizes basin conditions in relation to sustainable management criteria established in the GSP, the implementation of projects and management actions, and other information as specified in SGMA (Water Code § 10728.2) and the GSP Regulations (23 CCR § 356.4), and describes whether GSP implementation is meeting interim milestones and is on track to meeting measurable objectives and the sustainability goal for the basin. The Periodic Evaluation is a GSP implementation evaluation tool. Refer to SECTION 3 of the Guide to Annual Reports, Periodic Evaluations, and Plan Amendments for additional information about a Periodic Evaluation.

A **Plan Amendment** is a revision made by a GSA to its previously adopted GSP, often to make warranted changes to ensure the GSP reflects the most current groundwater management approaches. A GSA must submit the amended GSP to the Department, along with a Periodic Evaluation that explains and justifies the GSP Amendment. Prior to adopting the amended GSP, the GSA must hold a public hearing to adopt the amended GSP, at least 90 days after providing notice to cities and counties within the area of the proposed GSP Amendment. The GSA must review and consider comments from any city or county that receives notice and must consult with a city or county that requests consultation within 30 days of receipt of the notice. Refer to SECTION 4 of the Guide to Annual Reports, Periodic Evaluations, and Plan Amendments for additional information.

A **Periodic Review** of a GSP is an evaluation and assessment of an approved GSP performed by the Department at least every five years. When performing a Periodic Review, the Department ensures the GSP, as implemented, remains compliant with SGMA, in substantial compliance with the GSP

Regulations, and is being implemented in a manner that will likely achieve the sustainability goal. The Department may rely on Annual Reports and Periodic Evaluations prepared and submitted by the GSA as well as other available information when performing Periodic Reviews. The Department will issue a written assessment reporting the results of its Periodic Reviews, which includes a determination of the status of the GSP and its implementation (i.e., Approved, Incomplete, or Inadequate). Refer to Section 3.5 of the Guide to Annual Reports, Periodic Evaluations, and Plan Amendments for additional information (and Water Code § 10733.8 and 23 CCR § 355.6).

2. What is a GSP Update, Five-Year Update, Periodic Update, and GSP Assessment?

GSP Update, Five-Year Update, and Periodic Update are terms that the Department realizes have been used, sometimes interchangeably, to refer to a Periodic Evaluation and/or Amendment of a GSP. To be consistent with the GSP Regulations, the terms Periodic Evaluation and Amendment should be used instead and as appropriate. Descriptions of a Periodic Evaluation and an Amendment and GSAs' roles in relation to these efforts, are provided in SECTION 3 and SECTION 4, respectively, of the Guide to Annual Reports, Periodic Evaluations, and Plan Amendments.

GSP Assessment - the Department is required to evaluate and assess adopted GSPs and amended GSPs submitted by GSAs and issue written assessments that include a determination of the status of the GSP or amended GSP and its implementation if applicable, as Approved, Incomplete, or Inadequate. For an Approved GSP, both the GSA and the Department are required to periodically evaluate and assess the GSP; the GSA's evaluation and assessment of its approved GSP is referred to as a Periodic Evaluation and the Department's evaluation and assessment of an approved GSP is referred to as a Periodic Review. The Department does not conduct a Periodic Review of a GSP that it has determined to be Inadequate and has referred to the State Water Resources Control Board unless additional assessment of an Inadequate GSP is requested by the State Water Resources Control Board under Water Code § 10735.2(b).

3. Must GSAs submit an Annual Report the same year that the Periodic Evaluation is due?

Yes. Annual Reports serve a different purpose than Periodic Evaluations (see FAQ #1, including SECTION 2 and SECTION 3 of the Guide to Annual Reports, Periodic Evaluations, and Plan Amendments); (also see Water Code § 10728 and 23 CCR § 356.2 for Annual Reports; and Water Code § 10728.2 and 23 CCR § 356.4 for Periodic Evaluations).

4. How frequently should a Periodic Evaluation of a GSP be performed?

A Periodic Evaluation should be performed by a GSA at least every five years, and whenever the GSA amends its GSP (see 23 CCR § 356.4). Below are some common scenarios:

Scenario 1: If the Department has determined a GSP to be Inadequate, is the GSA required to submit a Periodic Evaluation?

No. If the Department has declared a Plan to be Inadequate, evaluation of SGMA compliance for that Plan shifts to the State Water Resources Control Board. As a result, Periodic Evaluations are not required for GSPs the Department has determined to be Inadequate; **Periodic Evaluations are required only for GSPs the Department has previously approved**. GSAs with Inadequate GSPs

should coordinate with the State Water Resources Control Board on steps necessary to retain local control and avoid state intervention; in the meantime, however, the GSA must continue to submit Annual Reports and associated data for the basin/subbasin to the Department for review.

Scenario 2: If a GSA revised and resubmitted its GSP in response to the Department's Incomplete determination on the initial GSP and the revised GSP received an Approved determination, when is the first Periodic Evaluation due?

A Periodic Evaluation is due for an Approved plan at least every five years from the date the Plan was initially submitted which can be found on the Department's SGMA Portal. That deadline remains unchanged by modifications to the Plan to address deficiencies that render the Plan incomplete. Also note that the 'due by date' for the first Periodic Evaluation and associated Periodic Review by the Department will be indicated on the cover letter accompanying the Department's Approved determination. For this scenario, the Periodic Evaluation will be due by a specific date in the year 2025 (for a critically overdrafted basin), or by a specific date in the year 2027 (for a non-critically overdrafted basin).

Scenario 3: If a GSA amends its GSP a few months after submitting a Periodic Evaluation, should the GSA still submit another Periodic Evaluation along with the amended GSP?

Yes, the GSP Regulations (23 CCR § 356.4) require a GSA to evaluate its GSP whenever the GSP is amended and provide a written assessment to the Department. The Periodic Evaluation should indicate the components of the Plan that were amended. The Department does not have the authority to waive the requirement for submitting a Periodic Evaluation when a GSP is amended, even if a GSA amends its GSP shortly after submitting a Periodic Evaluation. Accordingly, and in the interests of efficiency, GSAs may want to consider timing GSP Amendments to align with the **due date of their Periodic Evaluations.**

5. If a GSA amends its GSP, can it be considered a Periodic Evaluation?

No, a GSP Amendment is not a Periodic Evaluation. However, a Periodic Evaluation must be performed by a GSA whenever it amends its GSP. The Periodic Evaluation must be submitted to the Department along with the amended GSP. For additional information about a Periodic Evaluation and GSP Amendment, refer to SECTION 3 and SECTION 4, respectively, of the Guide to Annual Reports, Periodic Evaluations, and Plan Amendments.

6. Does a Periodic Evaluation need to be submitted for each subbasin?

Each subbasin that has an approved GSP or approved Alternative to a GSP (see FAQ #7) is required to submit a Periodic Evaluation at least every five years, and whenever an approved Plan is amended.

7. Is a basin with an approved Alternative to a GSP required to perform a Periodic Evaluation?

Yes, a basin with an approved Alternative is required to resubmit the Alternative every five years to the Department as specified by Water Code §10733.6(c) and 23 CCR § 358.2(b), which essentially serves as the functional equivalent of a Periodic Evaluation. The Department will conduct Periodic Reviews of approved Alternatives in order to determine if implementation is still likely to achieve basin sustainability goals on SGMA timelines and whether recommended corrective actions are being addressed.

8. Will the Department evaluate and assess the Periodic Evaluation? Will the Department issue a determination and recommended corrective actions on submitted GSP Periodic Evaluations?

The Department is required to periodically review an approved GSP and issue an assessment at least every five years. During this process, the Department relies on information and data provided in Annual Reports and Periodic Evaluations prepared and submitted by a GSA, and other available information. As part of its Periodic Review, the Department will issue a written assessment that includes a determination of the status of the GSP (i.e., Approved, Incomplete, or Inadequate). The Department's Periodic Reviews may also issue recommended corrective actions to ensure that GSP implementation remains likely to achieve basin sustainability goals on SGMA timelines. Also see SECTION 3.5 of the Guide to Annual Reports, Periodic Evaluations, and Plan Amendments (including Water Code §§ 10733(a), 10733.8; and 23 CCR § 355.6).

9. Will the Department evaluate and assess the amendments made to a GSP? Will the Department issue a determination and recommended corrective actions on an amended GSP?

Yes, the Department will evaluate the amended portions of an Approved GSP, the accompanying Periodic Evaluation prepared by the GSA, and any new information that is relevant to the amendments or other Plan elements. The Department will issue a written assessment that includes a determination of the status of the amended GSP as Approved, Incomplete, or Inadequate (see 23 CCR 23 § 355.10). For GSPs that the Department has previously found inadequate and have therefore been referred to the State Water Resources Control Board, the Department will conduct assessments of subsequent GSP amendments only when requested by the State Water Resources Control Board under Water Code § 10735.2(b).

10. For a basin/subbasin with multiple GSPs, should multiple Periodic Evaluations be submitted to the Department? Does a coordination agreement need to be resubmitted?

GSAs in a basin/subbasin with multiple GSPs may submit a Periodic Evaluation for each respective GSP or a single Periodic Evaluation for the entire basin/subbasin. Coordination agreements should be reviewed as part of the Periodic Evaluation, revised as necessary, signed by all parties (if revised), and submitted to the Department. The Department will issue one written assessment for the entire basin/subbasin in its Periodic Review.

11. How do GSAs submit their Periodic Evaluations? Are data submissions required in addition to the written assessment?

The GSA's appointed plan manager should submit the Periodic Evaluation via the SGMA Portal (see SECTION 3.4 of the Guide to Annual Reports, Periodic Evaluations, and Plan Amendments for additional information). At this time, no additional data or information is required to be included with the written assessment. However, the Department may request GSAs to provide additional information that it believes may be necessary to evaluate the progress toward achieving the sustainability goal or the potential for adverse effects on adjacent basins (23 CCR § 355.6(e)). For example, the Department may request agencies to provide additional information related to the development and implementation of projects and management actions. It should be noted that Annual Reports largely act as the basis for submitting data to the Department.

12. How do GSAs submit a GSP Amendment?

The GSA's appointed plan manager should submit a GSP Amendment via the SGMA Portal (see SECTION 4.3 of the Guide to Annual Reports, Periodic Evaluations, and Plan Amendments for additional information), accompanied by a written Periodic Evaluation assessment.

13. Can a GSA submit a combined Periodic Evaluation and Plan Amendment (i.e., as a single document)?

No, a GSP Amendment and Periodic Evaluation are separate documents that serve different purposes and therefore, should be submitted as separate documents (also see SECTION 3 and SECTION 4 of the Guide to Annual Reports, Periodic Evaluations, and Plan Amendments for additional information).

14. Do any new data, descriptions, evaluations, and/or elements in the written assessment of the GSP Periodic Evaluation warrant doing a GSP Amendment, or at what point is an Amendment warranted?

GSP Amendments are made at the discretion of the GSA. The GSA assesses and determines whether the new information or data it provides in the written assessment of its Periodic Evaluation warrants a GSP Amendment. As part of the GSP Periodic Evaluation, the GSP Regulations require GSAs to provide descriptions of significant new information that have been made available since the GSP was adopted (or amended, or since the last Periodic Evaluation), which should include the GSAs' assessment of whether the new information warrants amendments to their GSP. Refer to SECTION 4 of the Guide to Annual Reports, Periodic Evaluations, and Plan Amendments for additional information on GSP Amendments.

15. Does a GSP Amendment need to update and reproduce the full GSP, or can an Amendment only reproduce the parts of the GSP that are updated?

An amended GSP should be a stand-alone document that meets the requirements of SGMA and the GSP Regulations, and should therefore, be a full GSP containing both the amended portions and the portions from the original GSP that have not been amended. The Department will evaluate the amended portions of the GSP and any new information that is relevant to the Amendment or other Plan elements. Portions of the Plan that have not been amended will not be evaluated unless the Department determines the proposed Amendment may result in changes to other areas or to other aspects of the Plan. The Periodic Evaluation that accompanies an amendment should clearly describe the portions of the Plan that were amended and the rationale for the changes. To expediate review of the changes made in the Plan, the Department requests that GSAs submit both a clean version and a redline strikethrough version of the amended Plan. For the redline strikethrough version, the GSA may submit only the portions of the GSP that were revised rather than the GSP in its entirety.

16. Does a GSA need to amend the GSP to identify a new representative monitoring site or establish sustainable management criteria for new monitoring points, if it will be using the same approach for the new sites as the GSP describes for existing sites?

A GSA may not need to amend its GSP if the only change is to identify a new representative monitoring site or establish sustainable management criteria for new monitoring sites using a consistent approach already used for the other sites. However, the GSA should clearly document any such changes in a Periodic Evaluation and Annual Report submitted to the Department for review. Ultimately, the decision to amend a GSP is at the discretion of the GSA and must be explained and justified. Also see SECTION 4.2 of the Guide to Annual Reports, Periodic Evaluations, and Plan Amendments for additional information.

17. What is the Department's expectation for information to be included in the first Periodic Evaluation relating to depletions of interconnected surface water due to groundwater extractions?

The Department expects that by the first Periodic Evaluation (i.e., in years 2025 or 2027), GSAs would have improved their overall understanding of depletions of interconnected surface water as more information and improved methodologies have become available, including any guidance the Department may issue. At a minimum, the Department expects the first Periodic Evaluation to discuss progress made toward addressing recommended corrective actions including how data gaps have been filled or are planned to be filled, describe method(s) that will be used or have been used to quantify the rate, timing, and volume of depletions of interconnected surface water due to groundwater extractions, and include revised sustainable manage criteria as appropriate.

18. Is a GSA required to review and respond to public comments received on or prior to developing Periodic Evaluations?

While the GSP Regulations do not have specific requirements with respect to public comments on Periodic Evaluations, a GSA may want to respond to public comments to address and resolve public questions or concerns pertaining to GSP implementation activities. In general, the Department interprets SGMA to foster and, in specific instances, require GSAs to consider all interested parties including the interests of all beneficial uses and users of groundwater in the establishment and operation of the GSA and the development and implementation of the agency's GSP (see e.g., Water Code § 10723.2, 10723.8(a)(4)). If a GSA elects to respond to public comments, the Department suggests that copies of those responses be provided to the Department so that they may be available for consideration by the Department, along with the comments themselves, during review of the Periodic Evaluation.

19. Will the Department hold a public comment period after GSAs submit a Periodic Evaluation or Amendment?

The GSP Regulations do not have specific requirements with respect to public comments on a Periodic Evaluation. However, the GSP Amendment process is subject to the same requirements as the initially submitted GSP (under Water Code 10733.4 and 23 CCR § 353.8). Therefore, the Department will provide a public comment period for a GSP Amendment. public drinking water systems.

AVAILABLE RESOURCES

1. News, Updates, and Upcoming Events

- water.ca.gov/
- 2. SGMA Webpage
 - water.ca.gov/Programs/Groundwater-Management/SGMA-Groundwater-Management

3. Best Management Practices for Sustainable Groundwater Management

- Monitoring Protocols, Standards, and Sites
- Monitoring Networks and Identification of Data Gaps
- Hydrogeologic Conceptual Model
- Water Budget
- Modeling
- Sustainable Management Criteria

4. Guidance Documents for Sustainable Groundwater Management

- Drinking Water Well Impact Guidance
- Stakeholder Communication and Engagement
- Engagement with Tribal Governments
- GSP Annotated Outline
- Resource Guide for Climate Change Data and Guidance

5. Data and Tools

- SGMA Portal
 - o Monitoring Sites
 - o GSPs
 - o Annual Reports
 - o Periodic Evaluations
 - o Alternative Plans
 - o Resources
- California's Groundwater Live
 - o Current Conditions
 - o Groundwater Levels
 - o Well Infrastructure Information
 - o <u>Land Subsidence</u>
- SGMA Data Viewer
- Groundwater Monitoring (CASGEM)
- Online System for Well Completion Reports (OSWCR)
- <u>Dry Well Reporting System</u>

6. Assistance and Engagement

- Communication and Engagement
- Technical Support Services (TSS)
- Facilitation Support Services (FSS)
- Written Translation Services (WTS)
- Sustainable Groundwater Management Grant Program

ATTACHMENT 2 – SWRCB STATE INTERVENTION: PROBATIONARY HEARINGS SCHEDULE AND TRIBAL ENGAGEMENT

Frequently Asked Questions: Groundwater, the Sustainable Groundwater Management Act, and State Intervention

The SWRCB has developed frequently asked questions regarding groundwater and SGMA. See this 11-page FAQ document on the following pages.

Fact Sheet: Probationary Designation and Groundwater Regulation by the State Water Board

This five-page fact sheet offers summary information regarding how the state will regulate groundwater use if local management is found to be inadequate under SGMA. See this fact sheet on the following pages.

Fact Sheet: Tulare Lake Basin Status and Public Engagement Opportunities

This one-page fact sheet provides information about the status of SGMA implementation in the Tulare Lake basin, including how the public can provide feedback to the SWRCB on the Draft Staff Report.

More information and resources can be found on the SWRCB's Groundwater Management Program webpage, here: https://www.waterboards.ca.gov/water issues/programs/gmp/index.html.

For more information, email <u>SGMA@waterboards.ca.gov</u> or call (916) 322-6508.





SUSTAINABLE GROUNDWATER MANAGEMENT ACT

Frequently Asked Questions

Groundwater, the Sustainable Groundwater Management Act, and State Intervention

What is groundwater?

Groundwater is water found beneath the Earth's surface. When rain falls to the ground, some of it flows along the surface in streams and rivers; some of it is used by plants; some of it evaporates and returns to the air; and some of it sinks into the ground and becomes groundwater. Groundwater makes up a significant portion of the Earth's fresh water.

Groundwater exists in - and slowly moves through - aquifers. Aquifers are made of layers of gravel, sand, sandstone, fractured rock, or other types of sediment. Large amounts of water can accumulate in aquifers. One or more aquifers can make up a groundwater basin.

To learn more about groundwater, visit this United States Geological Survey website.

Why protect groundwater?

Groundwater is one of California's greatest natural resources, making up a significant portion of the state's water supply. The state relies heavily on groundwater for its drinking water supply: approximately 80 percent of Californians use groundwater for drinking or other household uses. People in in small, rural, and disadvantaged communities are often even more dependent on groundwater. Groundwater also replenishes streams, creeks, rivers, and wetlands that support wildlife and is an important resource for crop irrigation in agriculture.



In drier years, when surface water is less available, groundwater can be used to make up for some of the lack of surface water: during typical years, groundwater makes up approximately 40 percent of California's total water supply but during dry years, approximately 60 percent of water used is groundwater.

What are current groundwater conditions in California? What are the consequences of depleted groundwater basins?

Some groundwater is replenished each year, due to rain, but this recharge varies by basin and depends on local precipitation amounts. Excessive groundwater pumping can overdraft aquifers, removing water faster than precipitation can recharge it.

In many basins, groundwater has been used for decades at rates that cannot be sustained because groundwater is less easily accounted for than surface water. Some groundwater basins in California are now <u>critically overdrafted</u> and groundwater levels have dropped below the depths many existing wells reach. This makes it harder to use groundwater for drinking water and irrigation. Overdraft can also cause streams and rivers to go dry, seawater to enter aquifers in coastal areas, water quality to degrade, and the land to subside, which reduces the space in the basin that can be recharged and causes significant and expensive harms to infrastructure.

More about basin conditions throughout the state can be found at the Department of Water Resources' *California Groundwater Live* website.

What is SGMA? What are its goals?

Overdraft has been occurring in many of California's groundwater basins for decades, causing infrastructure damage and causing wells to go dry in many places, including in rural, largely disadvantaged communities, and harming wildlife and ecosystems. In 2014, the state took action to halt overdraft and bring basins into balanced levels of pumping and recharge through the <u>Sustainable Groundwater Management Act (SGMA)</u>, a state law composed of <u>AB 1739 (Dickinson)</u>, <u>SB 1168 (Pavley)</u>, and <u>SB 1319 (Pavley)</u>.

The goal of SGMA is to achieve long-term sustainability in California's groundwater basins. SGMA required local agencies to adopt groundwater sustainability plans

for <u>high-priority</u> and <u>medium-priority</u> groundwater basins. Local agencies must report annually, meet five year milestones, and reach sustainability within 20 years.

What are the benefits of long-term groundwater basin sustainability?

All Californians benefit when groundwater is managed sustainably. If more groundwater was left in the ground, local economies, ecosystems, and communities would benefit in the following ways:

- Economies would be more resilient to drought. Maintaining higher groundwater levels and more groundwater in storage underground keeps groundwater accessible and gives irrigators more of a buffer against uncertain surface water supplies.
- Drinking water systems would be better able to comply with water quality requirements. When groundwater levels drop, water with contaminants can flow into wells, requiring water systems to drill new wells or increase treatment. Many small, rural, disadvantaged communities rely on groundwater for their drinking water supply and cannot afford the costs of additional treatment or well-drilling, where appropriate. As a result, their water systems may fall out of compliance with water quality requirements; stable groundwater levels help protect access to safe drinking water for these communities. It should be noted that, even if communities could afford to do so, drilling more wells is generally not a sustainable solution for safe drinking water. The State Water Board's Safe and Affordable Funding for Equity and Resilience (SAFER) drinking water program aims to foster more sustainable solutions for disadvantaged communities reliant on groundwater, especially through consolidations.
- Infrastructure replacement and maintenance costs would be lower.
 Preventing subsidence reduces private, local, and state costs, such as the costs of maintaining canal capacity or levees.
- Pumping groundwater would be more affordable for agriculture and other uses. Maintaining higher groundwater levels keeps pumping costs lower, well yields higher, and water treatment costs lower.
- Groundwater would support more ecosystems and contribute to greater surface water flows. Where groundwater and surface water resources are hydrologically connected, maintaining higher groundwater levels can benefit public trust resources, support tribal cultural uses of water, support recreation, and improve commercial fishing and subsistence fishing. Cold groundwater flowing into streams can be particularly important for salmon and other cold-

water species in summer and fall when surface water flows are lower and warmer.

How does SGMA work?

Historically, counties, courts, and irrigation districts have had authorities to manage groundwater. In 2014, the SGMA established a new framework for how groundwater will be managed locally to achieve long-term sustainability. SGMA requires local groundwater sustainability agencies (GSAs) – which can be local agencies like counties or other entities with authority –, that are in high-and-medium-priority groundwater-basins, to develop and implement groundwater-basins. GSAs are responsible for achieving long-term sustainable management of their groundwater basins within 20 years of adopting their GSPs.

What is a Groundwater Sustainability Plan? What makes a successful plan?

Groundwater sustainability plans (GSPs) outline how groundwater will be sustainably used and managed to avoid the following six undesirable results in the basins: significant and unreasonable declines in groundwater levels, reductions in groundwater storage, intrusion of seawater, degradation of water quality, subsidence of land, and depletions of interconnected surface waters.

GSPs must address the overuse and excessive groundwater pumping that causes overdraft in the basins and achieve balanced levels of groundwater use to reach long-term sustainability. For groundwater basins experiencing the most severe overdraft, categorized by the Department of Water Resources (DWR) as <u>critically overdrafted basins</u>, groundwater sustainability must be achieved by 2040. For the remaining <u>high-priority and medium-priority basins</u>, groundwater sustainability must be achieved 2042.

Who implements SGMA?

SGMA is implemented by local entities, known as <u>groundwater sustainability agencies</u> (GSAs), the <u>California Department of Water Resources</u> (DWR) and the <u>State Water Resources Control Board</u>. SGMA prioritizes local management and empowers GSAs

with the tools necessary to sustainably manage their groundwater basins, including the authority to charge fees. SGMA assigns DWR and the State Water Board distinct roles and authorities to ensure local groundwater management achieves SGMA's goals.

What is the role of GSAs?

Local agencies, such as water districts, counties, irrigation districts, cities, and other local government entities, formed GSAs in their basins to manage groundwater sustainably at the local level. GSAs are responsible for developing and implementing GSPs that detail how groundwater will be sustainably managed and used. A GSA can be formed by a single local agency or a combination of local agencies.

What is the role of the Department of Water Resources (DWR)?

DWR is the primary state technical assistance and oversight agency in SGMA. DWR is responsible for assessing and evaluating GSPs for compliance with SGMA. DWR conducts these assessments every five years. DWR provides ongoing assistance to local agencies through: best management practices and guidance documents to assist GSAs in developing GSPs; assistance documents including facilitation support and written translation; providing access to a variety of data and tools including data libraries and dataset viewers; and providing financial assistance via its Sustainable Groundwater Management Grant Program.

What is the role of the State Water Board?

The State Water Board acts when necessary to ensure SGMA is implemented successfully. It will temporarily intervene in groundwater management when the proposed management of a groundwater basin is deemed inadequate due to deficiencies in the groundwater sustainability plan (GSP) or GSPs (if there are more than one) for the basin. The process of state intervention begins after the board receives referrals from DWR for those basins whose plans are not compliant with SGMA.

During this process, the GSA (or GSAs, if there are more than one) must coordinate their ongoing management of the basin with the board, which will work directly with the

GSA or GSAs to resolve failures. The board also works directly with people who pump groundwater to learn more about the basin, and, after a year or more, to determine whether deficiencies have been addressed or whether additional steps are necessary, including the board potentially managing groundwater directly. If deficiencies are resolved, state intervention ends, and GSAs continue managing their basins at the local level without outside help.

What is state intervention?

When local sustainability efforts are inadequate, the State Water Board will temporarily intervene in the management of a groundwater basin in a process called *state intervention*. During this process, GSAs must coordinate their ongoing management of the basin with the board, which works directly with the GSAs to resolve deficiencies in their plans or efforts. Once deficiencies are resolved, state intervention will end, and GSAs will continue managing their basins at the local level without outside help.

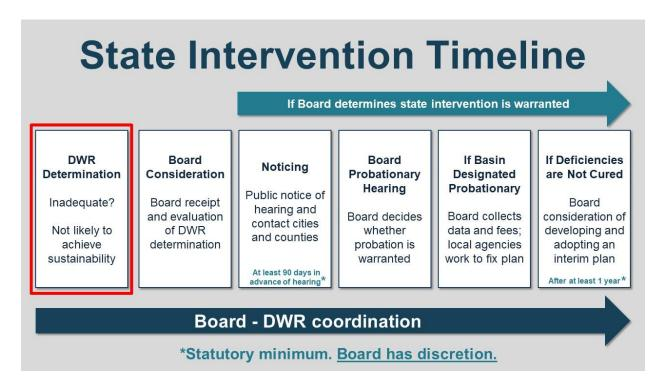
State intervention has two phases.

- 1. After consideration, the board may hold a public hearing and decide to place a groundwater basin in *probation*.
- 2. In the second phase, after another public hearing, the State Water Board may implement an *interim plan* for the basin.

If GSAs address the deficiencies, the state intervention process can end at any point before or during these phases, following a board decision.

What are the timelines for the two phases (probation and interim plan) in the state intervention process?

The pace of state intervention in a basin is contingent on many factors, including the complexity and urgency of the groundwater issues in the basin, GSA resource constraints and the level of public engagement. The following graphic outlines the steps for the two phases of state intervention, including the required public notice period:



What is probation?

Probation is the first phase of state intervention, but it is not automatic for all basins referred to the board and does not begin immediately.

Following the referral of a groundwater basin, the State Water Board must first review the information it receives from DWR and evaluate whether a probationary hearing is warranted. If it is, the board will provide at least 90-days' notice to cities and counties, and at least 60-days' notice to all known well owners, before it holds the probationary hearing.

At the hearing, the board may place a basin in probation if it finds that the GSA fails to sustainably manage its groundwater. Under probation, the board will work with GSAs to resolve failures and will require most groundwater pumpers in the basin to report information about their groundwater use.

Given that the board's efforts to provide groundwater management for the basin involve assessment, planning and enforcement costs, most groundwater pumpers will be required to pay fees to cover these costs, though exceptions will likely be made for small domestic users and disadvantaged communities.

The overall goal of probation is to gather information to inform and help local GSAs address deficiencies in their plans so they can sustainably manage their groundwater resources as soon as possible without outside help.

What is an interim plan?

An interim plan is the second phase of state intervention. If the GSA or GSAs have not achieved sustainable local management of their groundwater basin during probation, the State Water Board may adopt an interim plan that allows the board to implement the actions necessary to sustainably manage the basin's groundwater. An interim plan must include corrective actions to stop overdraft, a schedule for the corrective actions, and a monitoring plan. The board's interim plan may incorporate a GSP (in a basin with multiple GSPs) or portions of an existing GSP if that will help achieve sustainable management.

An interim plan may implement the following two types of actions to help protect groundwater. The first is called *demand management*. Demand management refers to actions that decrease the amount of water being pumped from the aquifer. The most direct example of demand management is enforcing a groundwater extraction allocation, which sets how much water each well owner is allowed to pump from the aquifer and limits them to that amount only. Groundwater extraction allocations would likely not apply to people who extract groundwater for household purposes only, as they are intended to reduce the extraction of groundwater for reasons other than human health and sanitation.

The other type of action is the development of *physical solutions*. A physical solution is infrastructure that is used to help manage groundwater. Engineered basins that allow water to percolate into an aquifer, known as recharge basins, are an example of a physical solution. Physical solutions can be used to help increase the supply of groundwater.

When does the State Water Board implement an interim plan for a basin?

The State Water Board <u>must wait at least one year</u> after a basin is placed in probation before it may begin providing notice of an interim plan adoption hearing.

Interim plans are likely to be used *only* when probation is not enough to help local GSAs sustainably manage their groundwater basins.

Which basins are being referred to the State Water Board, and why?

On March 2, 2023, DWR referred six basins to the board for state invention after determining that their GSPs were inadequate, meaning that the plans would not bring their basins into sustainable groundwater management by 2040. Consistent with the law, the GSAs for these basins were provided substantial technical assistance and reasonable time to develop their basin plans and fix the problems DWR identified after the plans were initially submitted. Comprehensive information about the plans and process can be found on DWR's SGMA Portal. Here is a list of the basins and summaries of their plan determinations:

<u>Chowchilla Subbasin</u> – Broadly, the GSP was found to lack adequate management criteria for multiple elements of sustainability, including groundwater levels and subsidence.

<u>Delta-Mendota Subbasin</u> – This is a large basin with 23 GSAs. Some components of the GSPs for the basin do not have coordinated data, methodologies, definitions of undesirable results or sustainable management criteria, and some documents contradict others. A common approach to these plan components is necessary for sustainable management.

<u>Kaweah Subbasin</u> –The GSPs did not set adequate management criteria for groundwater levels or subsidence in a manner required by SGMA and GSP regulations.

<u>Kern County Subbasin</u> – This is a large basin with 17 GSAs. The GSPs submitted for these management areas do not establish consistent definitions for undesirable results, and lack adequate and coordinated sustainable

management criteria for the chronic lowering of groundwater levels and subsidence.

<u>Tulare Lake Subbasin</u> – The GSP does not adequately define undesirable results or management criteria for groundwater levels or subsidence and does not sufficiently explain how GSAs will manage water quality.

<u>Tule Subbasin</u> – The GSPs do not justify their management criteria for chronic lowering of groundwater levels and subsidence.

What will happen to the basins that have been referred, and when?

Following the referral of basins to the State Water Board, the board will examine each referral and decide whether to move forward with probation in each case. For those basins where the board decides to move forward, a separate public hearing will be held for each basin. To set a hearing, the board must issue a 90-day notice to cities and counties for the basin, and a 60-day notice to all well owners.

Based on noticing requirements set by statute, should the board choose to move forward with probationary hearings related to any of the six basins referred in early March 2023, the earliest the board could hold a probationary hearing would be late summer 2023.

Do I have a say in the state intervention process?

Yes. The decision to place a basin in probation or on in interim plan is not one the State Water Board will take lightly, and it seeks public input on all aspects of these decisions, including the conditions of probation and, if later deemed necessary, the content of interim plans. A few examples of the conditions that the board may determine include:

- What deficiencies must GSAs resolve to end probation.
- If any extractors besides *de minimis* users (those who use less than 2 acre-feet per year) should be exempt from reporting information and paying fees.
- If any GSAs within a basin are sustainably managing their groundwater and should therefore be exempted from probation.

The board makes its decisions only after holding public hearings, during which it can hear directly from people in the basin and others affected by water management.

The primary intent of SGMA is to protect people who live in the basins from the devastating consequences of losing access to groundwater, so the board is eager to hear their concerns and understand their perspectives before making decisions that affect them directly.

All probationary plan hearings for groundwater basins during the state intervention process, or later, if deemed necessary, interim plan hearings, will be publicly noticed at least 60 days in advance. Hearings may be attended in person or remotely, and anyone may provide public comment.

To hear about opportunities to participate in the process and make your voice heard, register to receive notifications at this website, https://www.waterboards.ca.gov/water_issues/programs/sgma/, under "Stay Informed."

For more information, email <u>SGMA@waterboards.ca.gov</u> or call (916) 322-6508.

Revised March 1, 2023





SUSTAINABLE GROUNDWATER MANAGEMENT ACT

Probationary Designation and Groundwater Regulation by the State Water Board

This fact sheet offers summary information regarding how the state will regulate groundwater use if local management is found to be inadequate under the Sustainable Groundwater Management Act (SGMA). This fact sheet, and others, are available at the State Water Board's Groundwater Management Program webpage (www.waterboards.ca.gov/gmp).

Groundwater is a limited natural resource that Californians use for many purposes. In the state's high- and medium- priority groundwater basins, SGMA requires local groundwater sustainability agencies (GSAs) to develop and implement groundwater sustainability plans (plans) so that these uses can continue in the future.

If GSAs do not sustainably manage groundwater use in their basin, the State Water Resources Control Board (State Water Board or Board) can step in to manage the basin in a process called "state intervention." State intervention is SGMA's guarantee that sustainability goals are met. But state intervention may be costly for groundwater extractors and give them little influence over how the state regulates their groundwater extraction. The Board, the Department of Water Resources (DWR), and other organizations may be able to work with GSAs, groundwater extractors, and others to avoid state intervention. Please reach out if interested in assistance.

Steps in the Intervention Process

Triggers

The state will evaluate GSA efforts and basin conditions. During evaluation, lack of plans, lack of coordination, inadequate plans, or inadequate implementation can trigger the state intervention process for a high- or medium-priority basin. The specific state intervention triggers are listed in the table on the following page.¹

¹ Please refer to the Act regarding triggers if you are in a region covered by an alternative plan submitted to the DWR.



Any one of these conditions makes the state intervention process possible

Triggering Condition	If After
Basin is not covered by a GSA(s)	June 30, 2017
Water code section 10735.2(a)(1)	
Basin is in critical overdraft (DWR finding) and	Jan. 31, 2020
basin is not covered by plan(s) or plans in basin are not coordinated	
10735.2(a)(2)	
Basin is in critical overdraft (DWR finding) and	Jan. 31, 2020
DWR, in consultation with the Board, fails a plan or determines a plan is not	
being implemented in a manner likely to achieve sustainability	
10735.2(a)(2) and 10735.2(a)(3)	
Basin is not in critical overdraft (DWR finding) and	Jan. 31, 2022
basin is not covered by plan(s) or plans in basin are not coordinated	
10735.2(a)(4)	
Basin is not in critical overdraft (DWR finding) but is in long-term overdraft	Jan. 31, 2022
(Board determination) and	
DWR, in consultation with the Board, fails a plan or determines a plan is not	
being implemented in a manner likely to achieve sustainability	
10735.2(a)(4) and 10735.2(a)(5)(A)	
Basin is not in critical overdraft (DWR finding) nor long-term overdraft	Jan. 31, 2025
(Board finding) but there are significant depletions of interconnected	
surface waters (Board determination) and	
DWR, in consultation with the Board, fails a plan or determines a plan is not	
being implemented in a manner likely to achieve sustainability	
10735.2(a)(5)(B)	

Hearing

After a triggering condition occurs, the State Water Board may designate a basin probationary after providing notice and holding a public hearing. At the hearing, interested parties will have the opportunity to address the Board. A probationary designation will identify the deficiencies that led to intervention and potential actions to remedy the deficiencies.

Probation

Once a basin has been designated probationary, the Board may require groundwater extractors to install meters, measure and report all groundwater extractions, and pay fees to cover the cost of Board activities. The Board may also conduct investigations and gather data necessary for sustainable groundwater management.

Opportunity to End State Intervention

Local efforts will have the opportunity to fix the deficiencies that resulted in designation of the basin as probationary. Deficiencies may include lack of an agreement among GSAs in the basin to coordinate multiple plans, data gaps in the plans, or insufficient groundwater management efforts to achieve the sustainability goal. Groundwater extractors will be given a limited time (perhaps as short as 180 days) to address deficiencies before the Board may develop an "interim plan."

State Water Board Imposition of Interim Plan

The Board may develop and implement an interim plan for a probationary basin if the Board determines that a local agency has not fixed the deficiencies that resulted in the probationary designation. The Board will adopt the interim plan through a hearing process, similar to the probationary designation. An interim plan is intended to be a temporary measure to protect groundwater until effective local management is in place.

An interim plan will include corrective actions, a schedule for those actions, monitoring, and enforcement. An interim plan will likely focus on reducing groundwater use in the basin to sustainable levels as soon as practical. An interim plan may include elements of an existing plan or adjudication that the Board finds would help meet the basin's sustainability goal.

End of State Water Board Management

To end State Water Board management of groundwater, GSAs will have to demonstrate to the Board (which will consult with DWR) their ability and willingness to manage groundwater sustainably and address the issues that caused state intervention. This may require changes to the groundwater sustainability plans, revision of coordination agreements among the GSAs, pumping restrictions, or other measures to provide assurances that ongoing local management will be effective.

Adjudication Proceedings: A Detour with the Same Destination

The Board has authority to act if a triggering event occurs, regardless of whether the basin is going through an adjudication. Filing an adjudication will not delay or avoid the SGMA process and will not prevent state intervention. Courts must manage any groundwater adjudication proceeding in a manner consistent with the attainment of sustainable groundwater management within the timeframes set by SGMA. Any judgment entered in an adjudication action must not impair the ability of the basin's GSAs to comply with SGMA.

Reporting Requirements Require Comprehensive and Accurate Data

Probationary designation and interim plans may require pumpers to submit groundwater extraction reports. These reports must be submitted by well owners or operators (or their agents) to the State Water Board electronically. Reporters are required to provide extraction volumes, well details, well locations, the locations of parcels where groundwater is used, and

other information deemed necessary by the Board. Extractions must be measured by a method satisfactory to the Board.

More information on reporting

(https://www.waterboards.ca.gov/water issues/programs/sgma/reporting and fees.html).

Required Fees

The Board is required to set fees to recover the cost of probation and intervention activities. The amount of the fees depends on factors such as costs associated with data gathering, enforcement activities, and California Environmental Quality Act (CEQA) compliance. The current annual fee for groundwater extractions in a probationary basin is a base fee of \$300 per well and \$40 per acre-foot of water extracted. Fees are collected with each annual groundwater extraction report. Late reporters are subject to late fees and may be subject to additional administrative liability or misdemeanor penalties.

More information on fees

(https://www.waterboards.ca.gov/water issues/programs/sgma/reporting and fees.html).

Sustainability is at the Basin Scale

The intent of SGMA is to reach groundwater sustainability at the basin scale. Close coordination at the local level will help. While the Board may focus probation and interim plan efforts in specific parts of basins, the Board must consider the entire basin when deciding on a course of action. Reasons for a basin-scale approach include:

- ✓ Pumping volumes must be made consistent with sustainable yield, which is defined at the basin scale.
- ✓ The Board's interim plan must be consistent with water right priorities, which typically requires consideration of all rights to extract groundwater at the basin scale.
- ✓ Basin-wide data collection is necessary to determine where efforts should be focused or if
 efforts should be basin-wide.

SGMA's Interaction with State and Regional Board Authorities

SGMA does not supersede any existing State Water Board or Regional Water Quality Control Board authorities nor do these other authorities supersede SGMA. The Board will take other legal and policy priorities into account when weighing how to proceed with state intervention. Intervention planning may include consideration of the effects of groundwater extraction on public trust resources, drinking water needs of disadvantaged communities, and the human right to water.²

Information on human right to water (https://www.waterboards.ca.gov/water issues/programs/hr2w/).

GSAs may find value in harmonizing their activities under SGMA with other efforts (of the GSAs or other parties) to meet requirements of other state or local regulatory programs. Contact the State Water Board's SGMA program at SGMA@waterboards.ca.gov to learn more about how SGMA can be coordinated with other programs at the State and Regional Water Boards.

For More Information

This fact sheet and additional information on SGMA are available at the: <u>State Water Board Website</u> (www.waterboards.ca.gov/gmp).

The Board's SGMA program can be contacted at SGMA@waterboards.ca.gov or 916-322-6508.

These online resources may be updated. Parties interested in updates are encouraged to subscribe to the State Water Board's <u>Groundwater Management email list in the General Interests section</u>

(https://www.waterboards.ca.gov/resources/email_subscriptions/swrcb_subscribe.html).

Additional SGMA information from DWR (www.water.ca.gov/SGMA).

Last updated: November 2022



Because groundwater is not easily visible, it is often taken for granted. As a result, groundwater basins around California have been overdrafted, which has put important drinking water and irrigation sources in jeopardy. The state's Sustainable Groundwater Management Act (SGMA), adopted by the Legislature in 2014, requires local agencies managing groundwater basins to develop and carry out sustainability plans so this water can be a resource communities can depend on for the future for drinking water, agriculture, habitat, and other needs.

Do you know what is happening with groundwater in the Tulare Lake basin?

The Tulare Lake groundwater basin is critically overdrafted; on average, water is being pumped out of the basin faster than it is recharged by rain and other sources. This threatens groundwater levels and drinking water quality, and causes the land surface to sink, potentially damaging infrastructure. In March 2023, the California Department of Water Resources (DWR) determined that the plan that local agencies in the basin wrote to manage groundwater is inadequate, meaning the plan does not do enough to protect groundwater resources for the future. After making that determination, as required by law, DWR referred the basin to the State Water Resources Control Board (State Water Board) for further review.

Now, through a public process, the State Water Board will decide in April, 2024 whether to place the Tulare Lake basin on probation. If this happens, some groundwater pumpers will need to report how much water they use and pay fees to the State Water Board until the state determines local agencies have a plan in place that protects groundwater in the basin.

You have a voice in the future of groundwater in the basin.

As someone who relies on groundwater in the Tulare Lake basin, you have a voice in the State Water Board's decision-making process. Sharing your comments can help shape the recommendations that staff will provide to the State Water Board and help the Board decide if the Tulare Lake basin needs to be put on probation and, if so, what improvements to the basin's plan should happen to better manage groundwater in your area.

Tulare Lake basin



How **YOU** can participate:

- ► In writing: You can provide a comment on the Draft Staff Report.
- Online: Join the virtual public workshop on Zoom: November 3, 2023 11:00 am – 1:30 pm
- ► In person: Join the public workshop in Hanford, CA:
 November 8, 2023
 6:00 pm 8:30 pm
- ► Attend the hearing: April 16, 2024

 For more details on how to participate, please review the notice.

Stay informed! Visit our website to subscribe to the Board's Groundwater Management email list and learn more: www.waterboards.ca.gov/sgma

ATTACHMENT 3 – BACKGROUND INFORMATION ON DWR'S LOCAL ASSISTANCE

Tribal Liaisons and staff in DWR's regions can provide information and help local agencies and interested parties connect with DWR and locate resources, including guidance on communication and engagement and assistance services such as technical support, facilitation support, written translation, and financial assistance.

The program(s) that each Tribal Liaison covers, and their contact information can be seen below. More information about the programs and work that these staff do can be found in the last attachment of this agenda package.

Meet Your Southern Region Office (SRO) Tribal Liaisons



Jennifer Wong

- Water Management Branch, Special Projects
- Jennifer.Wong@water.ca.gov
- 818-549-2343



Pakiza Chatha

- Water Management Branch, Special Projects
- Pakiza.Chatha@water.ca.gov
- 818-549-2318

Southern Region Office Location: 770 Fairmont Ave. Suite 200, Glendale, CA 91203

SRO staff in general collect and analyze groundwater data, investigate and report groundwater conditions, provide grants and technical expertise, assist locals in implementing SGMA and the California Statewide Groundwater Elevation Monitoring (CASGEM) Program, work on Bulletin 118 updates, collect land-use data and develop water-use estimates for a variety of statewide water planning efforts, assist in drought resiliency and monitoring efforts, and more.



ATTACHMENT 4 – DWR'S SGMA ASSISTANCE, DWR'S DROUGHT TOOLS, SGMA TAG AND OTHER DWR WEBSITES AND EVENTS

Statewide Groundwater Management Assistance

DWR will continue to provide <u>assistance</u> and guidance to locals throughout plan implementation under SGMA.

Planning Assistance

- Basin Points of Contact/Regional Coordinators: Each high- and medium- priority basins are assigned a Point of Contact (POC) and a Regional Coordinator (RC) from DWR Region Offices. POCs and RCs assist GSAs and stakeholders in the basin to connect with DWR and locate resources for assistance.
- Facilitation Support Services (FSS): Provides professional facilitators to help GSAs foster discussions among diverse water management interest groups. GSAs or other groups coordinating with the GSAs to develop and implement GSPs, are eligible to apply on a continuous basis using the following Link.
- Written Translation Services (WTS): Available to help GSAs, or other groups assisting in local SGMA implementation efforts, to communicate the groundwater planning activities with their non-English speaking constituents. GSAs or other groups coordinating with the GSAs to develop GSPs, are eligible to apply on a continuous basis using the following Link.
- **Communication and Engagement Toolkits:** Available to help the GSAs communicate and educate the public and interested parties in their basins about groundwater and SGMA.

Technical Assistance

- Data and Tools: Statewide datasets and models have been developed to assist GSAs and the public by providing information to help with the development of GSP elements. The following datasets and tools have been made available:
 - Online interactive maps for the public to view and download SGMA datasets, now on CalGW Live: https://sgma.water.ca.gov/CalGWLive/ and also on the SGMA Data Viewer, including groundwater levels, wells, environmental, land use and subsidence data.
 - InSAR Subsidence Dataset has been updated through April 1, 2023.
 - 2020 Statewide Land Use Dataset has been updated as of March 2023.
 - o California's Groundwater Conditions Semi-Annual Update: October 2023 report.
 - Sacramento Valley Surface-Groundwater Interaction Model (SVSim) update is available on Open Data.
 - o For Central Valley basins, a <u>water resources management and planning model</u> that simulates groundwater, surface water, stream-groundwater interaction (C2VSim-FG) is available.
 - Aerial electromagnetic (AEM) surveys flown by helicopter over basins provides data to understand basin conditions and inform where water can be applied to recharge the basin.

• Guidance and Education:

- DWR's <u>Best Management Practices (BMPs)</u> and <u>five Guidance Documents</u> to provide clarification, guidance, and examples to help GSAs develop elements of a GSP.
- <u>California's Groundwater Update</u>: State's official publication on the occurrence and nature of groundwater in California.



Financial Assistance

<u>Sustainable Groundwater Management (SGM) Grant Program</u>: provides funds to develop and implement sustainable groundwater planning and projects.

- DWR released Guidelines and Proposal Solicitation Package (GL/PSP) in December 2021 for at least two
 rounds of grant funding.
 - Round 1 provided approx. \$150.5 million (M) to support 119 individual projects across 20 critically overdrafted (COD) groundwater basins, in May 2022, for planning and implementation projects to help comply with SGMA.
 - Round 2 will provide nearly \$190M available to high and medium priority basins for planning and implementation projects to help comply with SGMA. The final recommended funding list for this round was released on September 12, 2023.
- In addition to the grant solicitations, DWR is providing additional support through its <u>Underrepresented</u> <u>Community Technical Assistance Program (URC TA Program)</u> that helps identify the needs, risks, and vulnerabilities of these communities with respect to SGMA implementation.
- For questions, please contact DWR's Financial Assistance Branch at SGWP@water.ca.gov.

<u>LandFlex Program</u>: provides immediate drought relief to drinking water wells in drought-stricken communities and limit unsustainable groundwater pumping in critically overdrafted basins.

- DWR, in coordination with the California Department of Food and Agriculture, awarded \$25M on February 23, 2023 to three GSAs to help preserve critical groundwater supplies in Central Valley communities.
- Phase 2 of the program will make approximately \$10M available, open only to the four remaining eligible GSAs who applied during the onset of the program: Lower Tule River Irrigation District, Pixley Irrigation District, Mid-Kaweah, and Westside Water District.
 - o The Phase 2 solicitation was open from June 14 through June 28, 2023.
- For questions, please contact DWR's Financial Assistance Branch at SGWP@water.ca.gov.

<u>Integrated Regional Water Management (IRWM) Implementation Grant Program</u>: provides funding for projects and programs that implement an IRWM Plan, including groundwater management projects.

- In Round 2 Cycle 1, DWR awarded \$57.13M to 16 IRWM Regions from seven Funding Areas, finalizing awards on February 6, 2023.
- In Round 2 Cycle 2, DWR awarded \$143.7M to 23 IRWM Regions from ten Funding Areas, finalizing awards on April 28, 2023.
- On February 23, 2023, \$15M in grant funding was awarded to support local water projects in the San Joaquin Valley, via DWR's IRWM Program.
- For questions, please contact DWR's Financial Assistance Branch at dwr.irwm@water.ca.gov.



2021 Urban and Multibenefit Drought Relief Funding: provides financial assistance to address drought impacts through implementation of projects with multiple benefits.

- DWR released the Phase 1 awards on December 23, 2021, totaling \$8.74M for Disadvantaged Communities and Tribal Set Aside and \$44.9M in general drought relief funding.
- For questions, please contact the program at <u>urbandrought@water.ca.gov</u>.

2022 Urban Community Drought Relief Grant Program: provides financial assistance to address drought impacts through implementation of projects with multiple benefits.

- This program provides nearly \$300M for Urban Communities, Conservation for Urban Suppliers, and Turf Replacement funding and is a separate program from the 2021 Urban and Multibenefit Drought Relief Solicitation. An initial phase of awards was released on February 2, 2023 and subsequent awards were released on April 6, 2023 and June 8, 2023.
- For questions, please contact the program at urbandrought@water.ca.gov.

<u>Small Community Drought Relief Program</u>: provides immediate and near-term financial and technical assistance to small communities facing water supply challenges because of the current drought.

- This program offers \$200M in funding to support small communities facing water supply challenges due to the current drought, available on a first come, first serve bases until all funds have been expended.
- For questions, please contact (916) 803-9251 or by email at SmallCommunityDrought@water.ca.gov.

DWR Grants Best Practices and Tips for Success

This webpage is an attempt to reduce roadblocks in the grant application process by walking through each step of the process and identifying helpful tips and best practices, as well as providing other resources that may be beneficial. These tips are for under-resourced communities who are unfamiliar with the DWR grants process or do not have the capacity to hire a consultant. However, these steps can be useful for anyone who is applying for or administrating a DWR grant.

The website includes a flowchart of a typical DWR grant program cycle that can help you determine which step of the grant process you are in. The flowchart shows steps at the **pre-application**, **application**, and **administration** phases. There are also seven steps with information about each step of the grant process, which also include some tips for success.

More information and resources can be found on the Grants Best Practices webpage, here: https://water.ca.gov/Work-With-Us/Grants-And-Loans/Grants-Best-Practices.

DWR Region Office SGMA Points of Contact (POCs)

DWR's four Region Office SGMA POC maps and contact information are subject to change and can be found here:

- Northern Region
- North Central Region

- South Central Region
- Southern Region

DROUGHT TOOLS AND PROGRAMS

A Dry Domestic Well Susceptibility and Reporting Fact Sheet can be found online, here.

Dry Domestic Well Susceptibility Tool

DWR, in coordination with the State Water Resources Control Board, has developed an interactive dashboard, called the Dry Domestic Well Susceptibility within Groundwater Basins Dashboard (Dry Well Susceptibility Dashboard and tool), to identify areas within groundwater basins throughout the State that may be prone to water supply shortages due to domestic drinking water wells going dry. The dashboard identifies the density of "susceptible" domestic wells per square mile based on recent groundwater level measurements and modeled future depth to water. If the modeled future depth to water falls below the dry well depth of a domestic well, the well is labelled susceptible.

The Dry Well Susceptibility Dashboard is housed on the <u>California's Groundwater Live</u> web-based platform which contains the latest information and data on groundwater conditions across the State. The State, local agencies, and well owners can use this dashboard to anticipate where wells may be susceptible to inform drought preparedness decision-making and resource allocation. To use this tool, navigate to California's Groundwater Live website and click the <u>Dry Domestic Well Susceptibility</u> tab.

Dry Well Reporting System

The <u>Dry Well Reporting System</u> is a user-friendly online form, available in English and Spanish, for reporting when a domestic water well goes dry. DWR manages the Dry Well Reporting System to help centralize and disseminate information statewide when well outages are reported. This centralized reporting system helps ensure that local and State agencies are quickly notified and can respond to provide available resources such as interim water supplies or appropriate funding sources to help address the issues.

<u>For Well Owners:</u> To report a dry well in this system, navigate to the Dry Well Reporting System website and click **Submit Report (Enviar Reporte)**. This will begin the online form process where basic information about the dry well can be reported to state and county officials managing drought emergency response assistance.

Information added to this site is intended to inform state and local agencies on drought impacts on household and certain agricultural water supplies. Collection of data is not to be construed as application for local, state or federal assistance. Individuals interested in assistance should visit the State's <u>Drought Assistance web page</u>. Information submitted through this site, except well owner name, contact information and personal address, will be visible to the public.

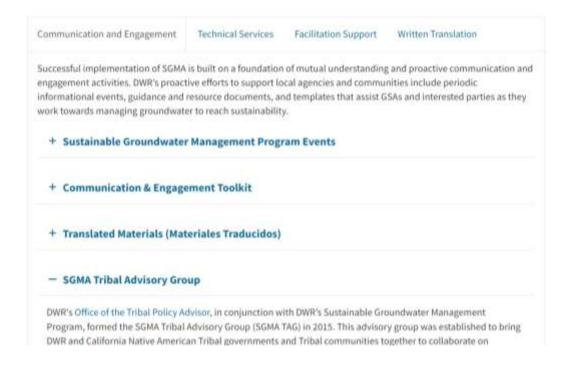


WEBSITES AND OTHER RESOURCES

DWR's Office of the Tribal Policy Advisor is the central point of coordinated communication and consultation with California Native American tribes to ensure proactive and meaningful consultation.

SGMA TAG Meetings and Materials, SGMA Outreach and Engagement

The historic passage of SGMA in 2014 set forth a statewide framework to help protect groundwater resources over the long-term. DWR promotes engagement with Tribes by providing outreach and engagement guidance to local agencies implementing SGMA and holds SGMA Tribal Advisory meetings to collaborate with Tribes. SGMA TAG meeting information and materials can be found on the SGMA Assistance and Engagement webpage, https://water.ca.gov/Programs/Groundwater-Management/Assistance-and-Engagement, under the 'Communication and Engagement' tab, 'SGMA Tribal Advisory Group' accordion, as seen below:



DWR also engages with Tribes who have Tribal trust lands in medium- and high-priority groundwater basins with an invitation to elect to join the <u>airborne electromagnetic (AEM) survey project</u> in California's high- and medium-priority groundwater basins, where data collection is feasible, to assist local water managers as they implement SGMA to manage groundwater for long term sustainability.

Awareness: Non-DWR Harmful Algal Bloom Research & Monitoring Funding

The National Oceanic and Atmospheric Administration (NOAA) awarded over \$20 million for harmful algal bloom and hypoxia research and monitoring in October 2023. For more information about this, please visit NOAA's website on this announcement.

